Public Meeting #2 January 18, 2022

# **Veterans Memorial Park Master Plan**

TOWAMENCIN TOWNSHIP, MONTGOMERY COUNTY, PENNSYLVANIA

The live presentation will start promptly at 7:00 PM. Please note this presentation is being recorded. There will be a Q&A / discussion at the end of the presentation. Please hold questions and comments until then.

If you are listening by phone, we ask that you remain muted – instructions will be provided on how to ask questions during Q&A.



Simone Collins Landscape Architecture

### AGENDA

- Introductions
- Schedule
- Public opinion survey to date
- Site analysis
- Preliminary concepts
- Precedent images
- Review of Future Meetings





#### TOWAMENCIN VETERANS COMMITTEE

- Michael Lewis Chair
- Joe Meehan Vice Chair
- Laureen Sendel-Grant Secretary
- Gordon Bell
- Barry Forgeng
- Barry Kenyon
- Bill Dauphinee
- Robert Dell
- Chet Ruminski
- Rich Marino
- Dan Littley
- Nancy Becker
- Carter LaBrocq



#### **MASTER PLAN PROCESS**



#### Transparent Public Process:

- 4 Study Committee meetings
- 4 Public meetings
- 1 Board of Supervisors meeting
- 10 Key Person Interviews
- Online Public Opinion Survey



#### MASTER PLAN SCHEDULE

Committee mtg 1 & Public Meeting #1 developed a list of possible design and programmatic elements for the park.

DATE	MEETING	MEETING DETAILS
June 28, 2021	Study Committee #1	Programming & Brainstorming
September 14, 2021	Public Meeting #1	Programming & Brainstorming
December 1, 2021	Study Committee #2	Site Analysis & Initial Concepts
January 18, 2022	Public Meeting #2	Site Analysis & Initial Concepts
March 28, 2022	Study Committee #3	Pre-Draft Plan Review
April 20, 2022	Public Meeting #3	Draft Plan
April 27, 2022	Board of Supervisors Meeting	Review and Comment on Draft Plan
May 23, 2022	Study Committee #4	Agree on Revisions
June 14, 2022	Public Meeting #4	Final Master Plan



## **DRAFT PARK MISSION STATEMENT**

"The mission of Towamencin Veterans Memorial Park is to honor the service of our armed forces while informing visitors about the importance of their service in a tranquil and passive park setting."



#### PUBLIC OPINION SURVEY: SUMMARY - 105 responses to date (01/17/2022)

- 94% of responders are Towamencin Residents
- Average of respondents' township residency: 17.9 years

#### Age of respondents?

- 0-24: 0
- 25-44: 33%
- 45-65: 40%
- 65+:27%

#### Household

 Approx. 60% of household respondents are 2-3 people

#### Family Member in the Military?

- Yes-87%
- No-13%

#### **Recreational Habits**

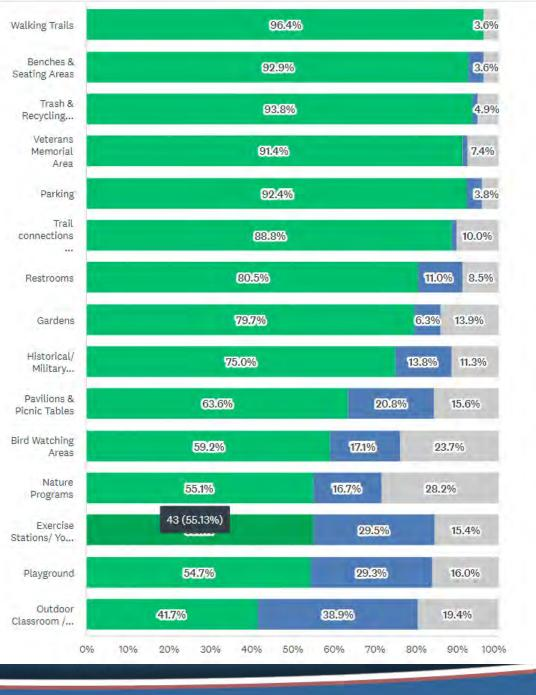
- All Towamencin parks visited
- Fischer's Park 93% of respondents visited
- Tennis Lukens Cemetery -20% of respondents visited
- Lots of visits to Valley Forge & Evansburg State Park

#### **Primary Recreational Activities**

- Walking/jogging-87%
- Township Sponsored Programs-47%
- Dog Walking-43%
- Playgrounds 38%
- (Top 4 responses out of 14)

#### PUBLIC OPINION SURVEY Park Elements

**Q15:** "Specifically, regarding the master plan for the proposed Veterans Memorial Park, which new or additional facilities and activities do you think should be considered?





#### PUBLIC OPINION SURVEY Q24: Additional Thoughts/ Comments Suggestions

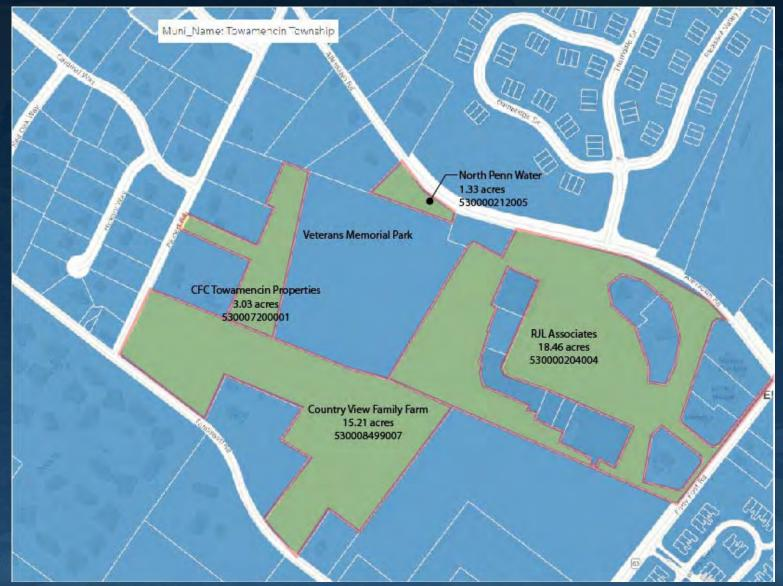
- Community spaces are important "Thank you for getting the opinions of those who live here."
- Preserve open space and curate a natural environment for the enjoyment of residents
- A place of peace, representing what we all need
- Walking trails pond gardens
- Design for quiet reflection no loud gatherings/parties/sporting events
- Quiet reflection, walking, yoga, quiet activities – no playground

- Appreciate those that served, serve, and gave their lives for our freedom
- An area for military to come for the ones THEY lost in wars over the years

   help aging veterans deal and come to terms with experiences.
- Security and safety of visitors
- Closed-in area where dogs can run
- Select furniture, equipment, etc. of an 18th century style – Township has participated in the armed forces since the colonial days



#### **REVIEW OF PARK SITE & ADJACENT PARCELS**





### **EXISTING CONDITIONS - COMPOSITE ANALYSIS**

#### \* North Penn Water Authority: Parcel to be donated to Township.





### SCALE COMPARISON





#### SITE ACCESS - EXISTING





#### **SITE ACCESS - POTENTIAL**













0

50

100

B North











#### CONCEPT 1

<u>CONCEPT 2</u>

CONCEPT 3


Elements of each concept can be mixed or matched with elements from other concepts

Access will be an important determinant to the final design

The existing driveway on Allentown Road likely to be kept at least as Township maintenance access



### **PRECEDENT IMAGES - PATHWAYS**





#### PRECEDENT IMAGES – GREEN & GRAY PLAZAS





**FDR Memorial** 






Sellersville



#### PRECEDENT IMAGES – PLAZAS & GREEN SPACES





#### PRECEDENT IMAGES – MEADOWS











#### **PRECEDENT IMAGES - MEMORIALS**















## **PRECEDENT IMAGES - GARDENS**

















## PRECEDENT IMAGES – ART / INTERPRETIVE / EDUCATIONAL















### PRECEDENT IMAGES - NATURE-BASED PLAY AREA


















Ollie Owl's natureplayground

Many animals and birds like me spend much of our time in trees. Trees provide a sofe place to build nests and raise babies. Perching in trees is also a great way to look for dinner!

Climb up a perch. What can you see?





Natural Lands Trust



Which concept do you like the best? Which elements do you like the best?



Veterans Memorial Park Master Plan – Public Meeting 2 1/18/2022

#### **POSSIBLE PARK ELEMENTS**

- Walking trails
- Trail connections
- Parking
- Restrooms
- Trash & recycling
- Pavilions & picnic tables
- Plazas
- Benches & seating areas
- Nature-based playground
- Exercise stations / Yoga area

- Veterans Memorial area
- Historical / Military hardware
- Open field / Lawn / Parade
   ground
- Bird watching areas
- Outdoor classroom
- Meadows
- Trees
- Gardens / Horticultural displays
- Stormwater best management practices (BMPs)











50

100

B North









## NEXT STEPS

1. Public Opinion Survey available until <u>March 31st, 2021</u>

- 2. Refine Concepts into Draft Master Plan
- 3. Conduct Key Person Interviews
- 4. Committee Mtg #3 <u>March 28th, 2022</u> Pre-Draft Plan





## NEXT MEETING:

DATE	MEETING	MEETING DETAILS
June 28, 2021	Study Committee #1	Programming & Brainstorming
September 14, 2021	Public Meeting #1	Programming & Brainstorming
December 1, 2021	Study Committee #2	Site Analysis & Initial Concepts
January 18, 2022	Public Meeting #2	Site Analysis & Initial Concepts
March 28, 2022	Study Committee #3	Pre-Draft Plan Review
April 20, 2022	Public Meeting #3	Draft Plan
April 27, 2022	Board of Supervisors Meeting	Review and Comment on Draft Plan
May 23, 2022	Study Committee #4	Agree on Revisions
June 14, 2022	Public Meeting #4	Final Master Plan



## CONTACT / MORE INFO

- Simone Collins Landscape Architecture Peter Simone, RLA, FASLA | Project Principal psimone@simonecollins.com | (610)239-7601
   Anita Nardone, PE | Project Manager anardone@simonecollins.com
- Michael Lewis | Chair, Towamencin Veterans Committee <u>mgilewis@comcast.net</u>
- Joe Meehan | Chair, Open Space and Parks Advisory Committee & Vice Chairperson for the Veterans Committee joe@viacelli.com
- Don Delamater | Township Manager <u>ddelamater@towamencin.org</u>

#### TOWNSHIP WEBSITE:

#### www.towamencin.org/parksnrecreation.html

The public opinion survey is available until March 31<sup>st</sup>. Please check the Township website for a link to the survey and for project updates.





#### SITE PHOTOS – Existing site access from Allentown Road





#### **SITE PHOTOS – Allentown Road frontage**





Veterans Memorial Park Master Plan – Public Meeting 2 1/18/2022

#### SITE PHOTOS – Culverts under Allentown Road





#### SITE PHOTOS – Tennis-Lukens Cemetery





#### SITE PHOTOS – Tennis-Lukens Cemetery





#### SITE PHOTOS – Open field at center of site and tree line along perimeter





## SITE PHOTOS – Soil erosion






#### SITE PHOTOS – Stormwater management outlet for shopping center





#### SITE PHOTOS – Possible access from shopping center via "land bridge"





#### SITE PHOTOS – Possible access from shopping center via "land bridge"





### SITE PHOTOS – Possible access from shopping center via "land bridge"





## SITE PHOTOS - Possible location of site access from shopping center



